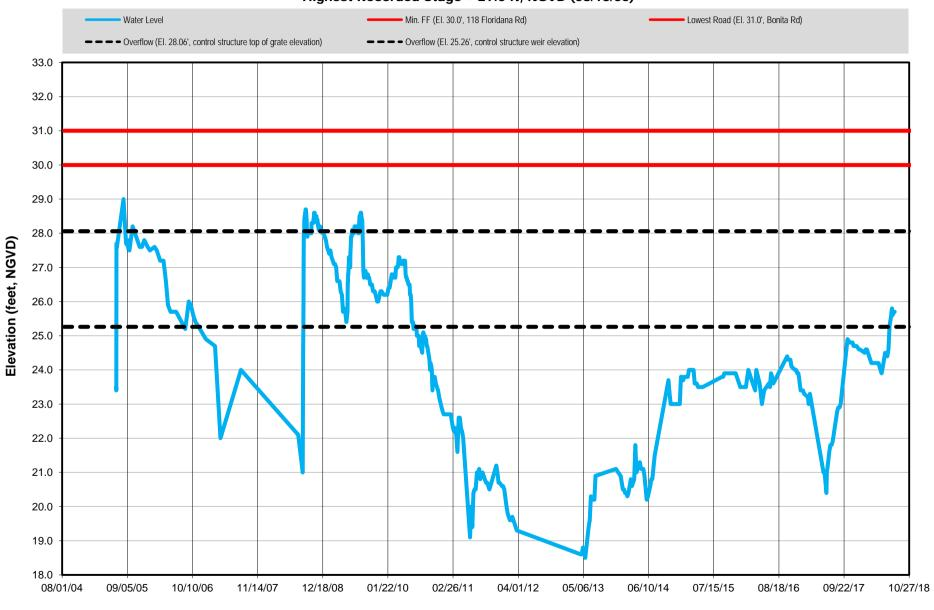
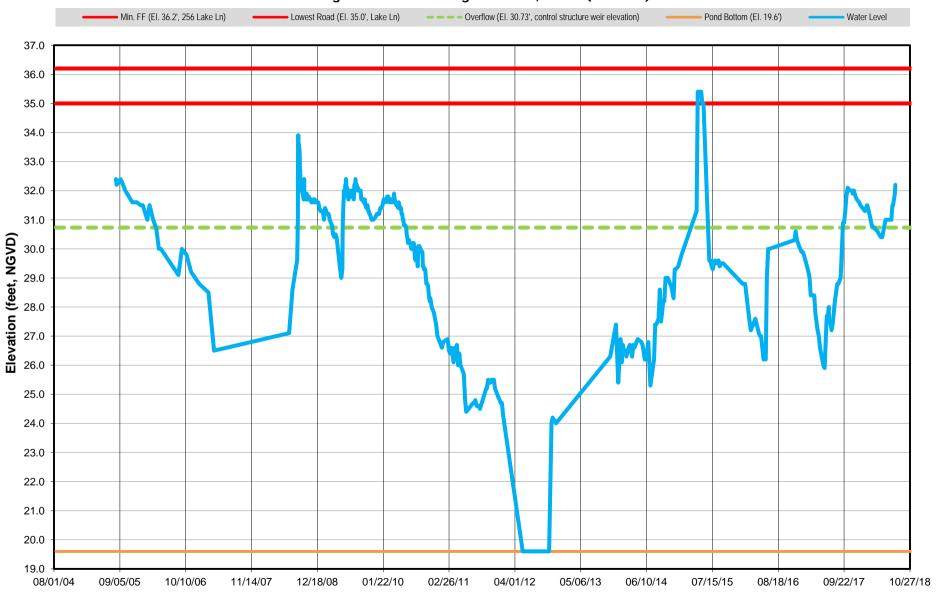
# Angeles Lake Water Levels (located south of Angeles Rd, west of Floridana Rd, north of Plumosa Rd, and east of Bonita Rd) Highest Recorded Stage = 29.0 ft, NGVD (08/13/05)



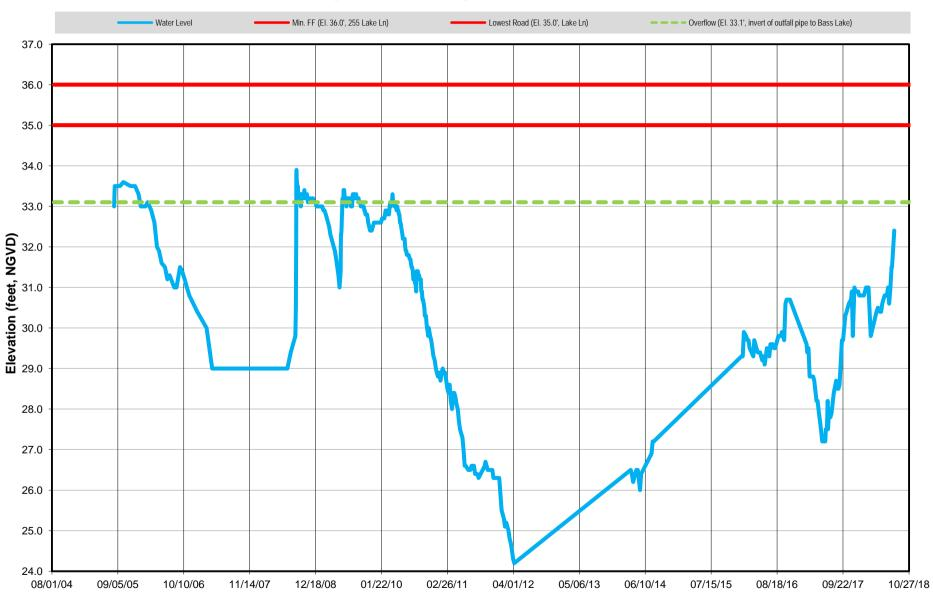
# Lake Anna Maria Water Levels (located south of Lantana Dr, west of Wisteria Dr, north and east of Jasmine Dr) Highest Recorded Stage = 56.9 ft, NGVD (10/11/04)



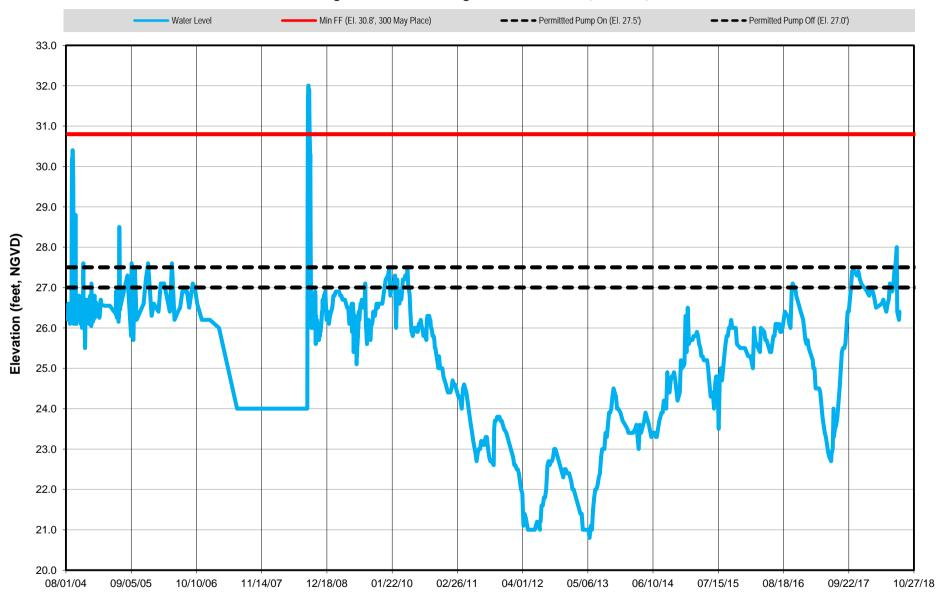
# Bass Lake Water Levels (located south of Ponce Ln, west of Pine Glen Dr, north of Bonita Rd, and east of Lakewood Dr) Highest Recorded Stage = 33.9 ft, NGVD (08/23/08)



# Bonita Lake Water Levels (located south of Lakewood Dr, west of Bonita Rd, north of Deleon Rd, and east of Pine Hill Rd) Highest Recorded Stage = 33.9 ft, NGVD (08/24/08)

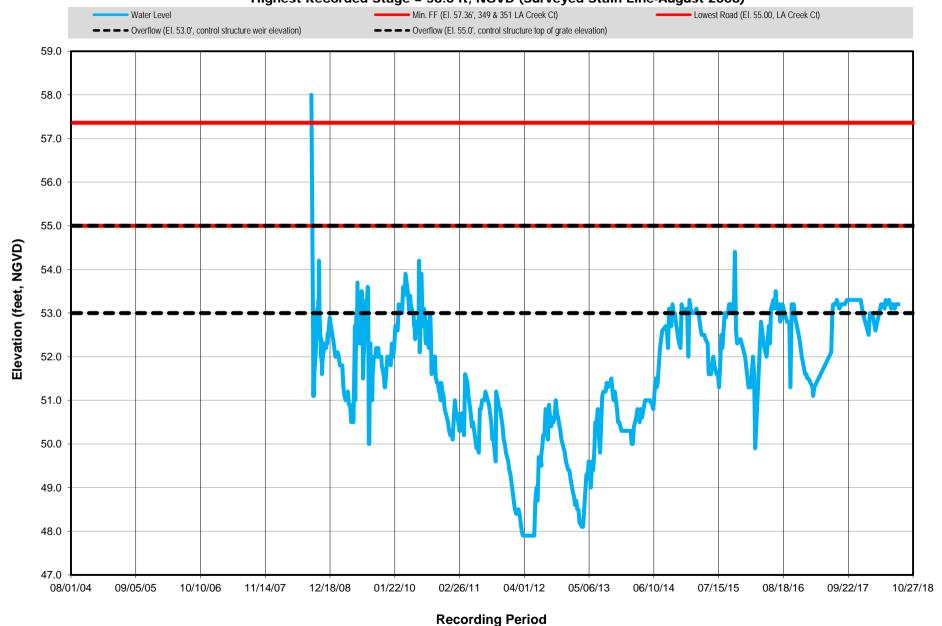


Lake Charles Water Levels
(located south of Cunningham Ln, west of Bill Keller Park, north of Colomba Rd, and east of Woodbound Lake)
Highest Recorded Stage = 32.0 ft, NGVD (08/26/08)

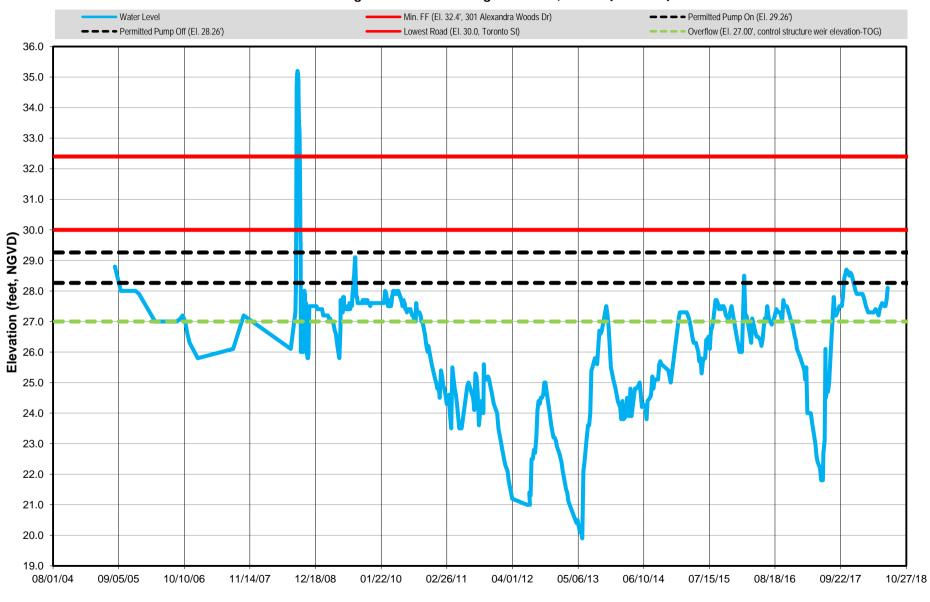


### **Cinnamon Bay Pond Water Levels**

(located south and west of LA Creek Ct, and north of DeBary Plantation Blvd)
Highest Recorded Stage = 58.0 ft, NGVD (Surveyed Stain Line-August 2008)



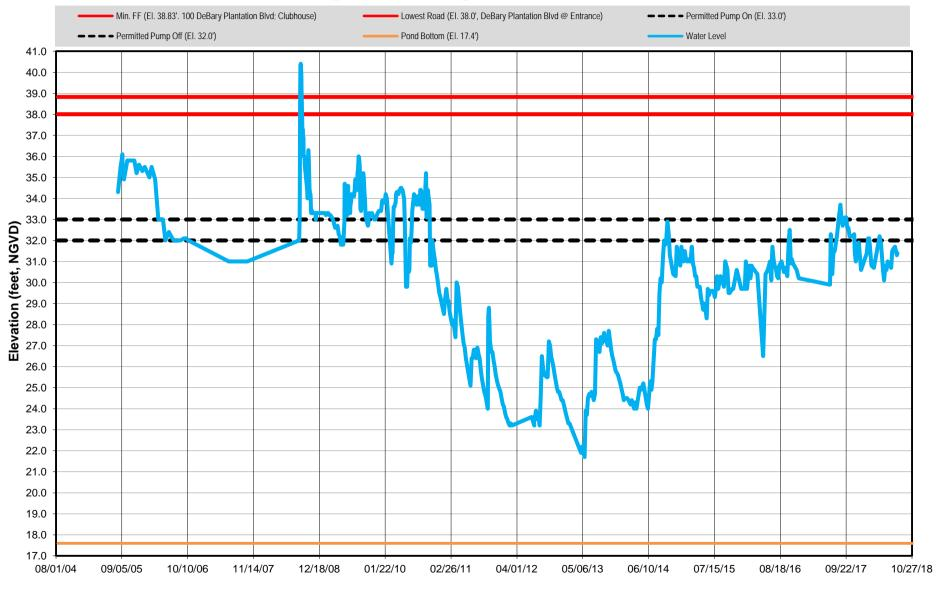
DBCC Pond Water Levels
(located south of Alexandra Woods Dr, west of Enterprise Rd, north of E. Highbanks Rd, and east of Toronto St)
Highest Recorded Stage = 35.2 ft, NGVD (08/30/08)



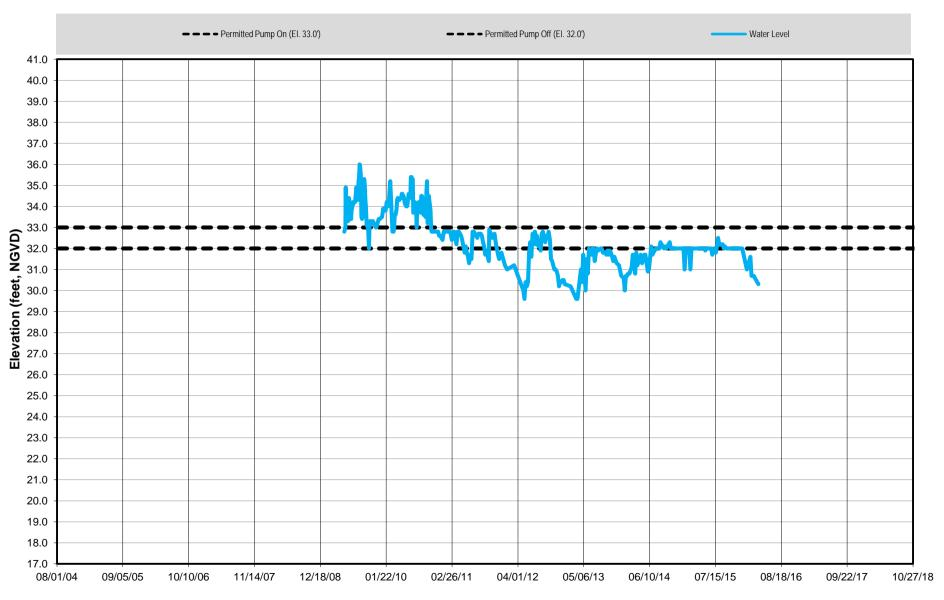
#### **DGCC Pond-1 Water Levels**

## (located south of Hollow Pine Dr, west of U.S. Highway 17-92, north of DeBary Plantation Blvd, and east of Beacon Club Dr)

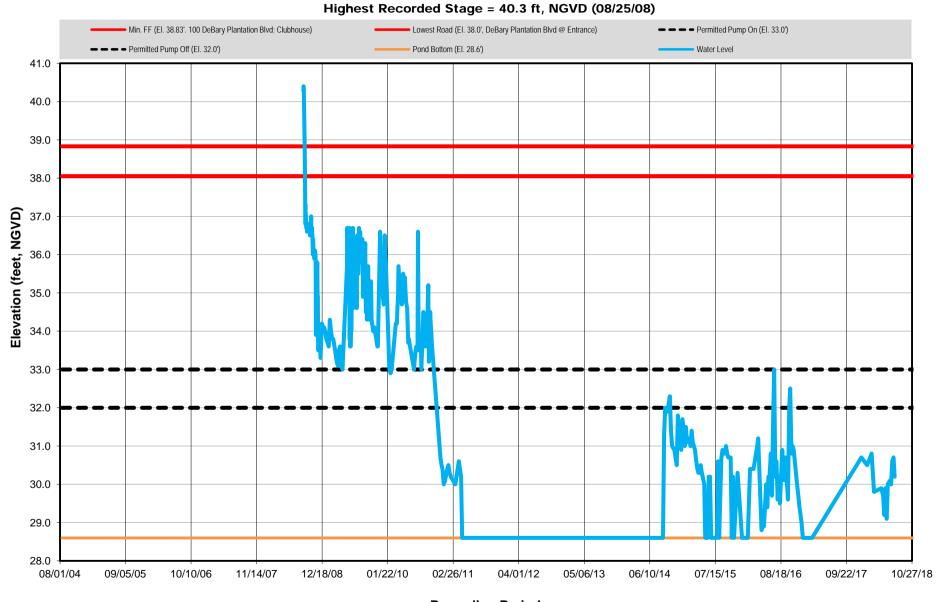
Highest Recorded Stage = 40.3 ft, NGVD (08/25/08)



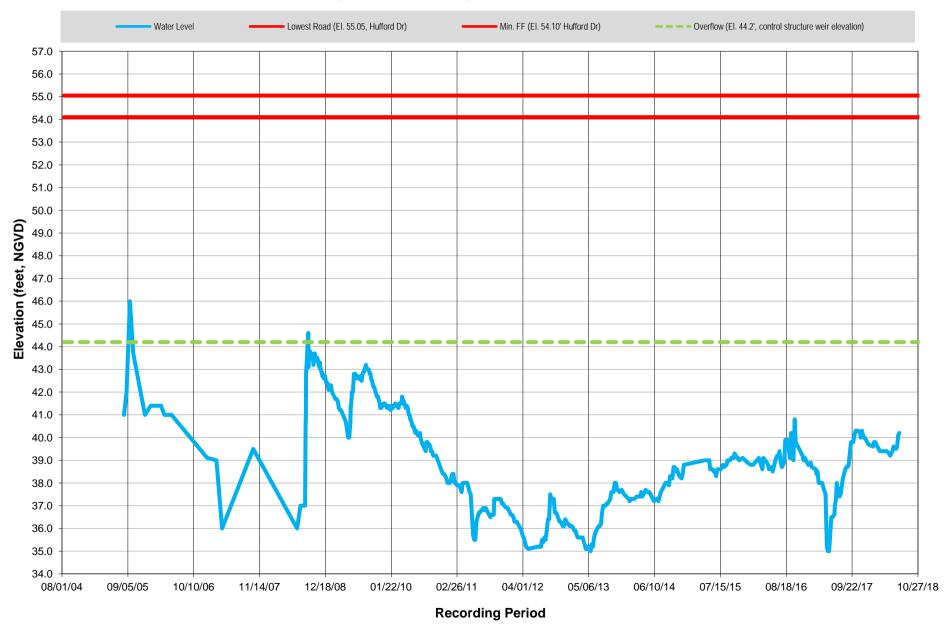
# DGCC Pond-2 Water Levels (located south of DeBary Plantation Blvd, west of Becan Club Dr) Highest Recorded Stage = 36.0 ft, NGVD (08/04/09)



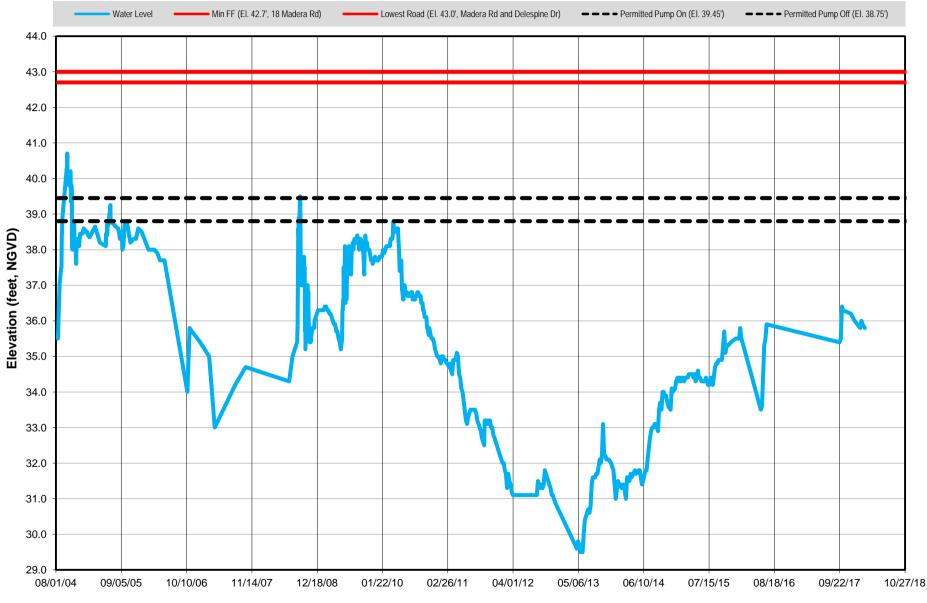
FDOT Pond
(located south of Hollow Pine Dr, west of the DGCC Pond, north of DeBary Plantation Blvd, and east of the Lower Lake Ct)



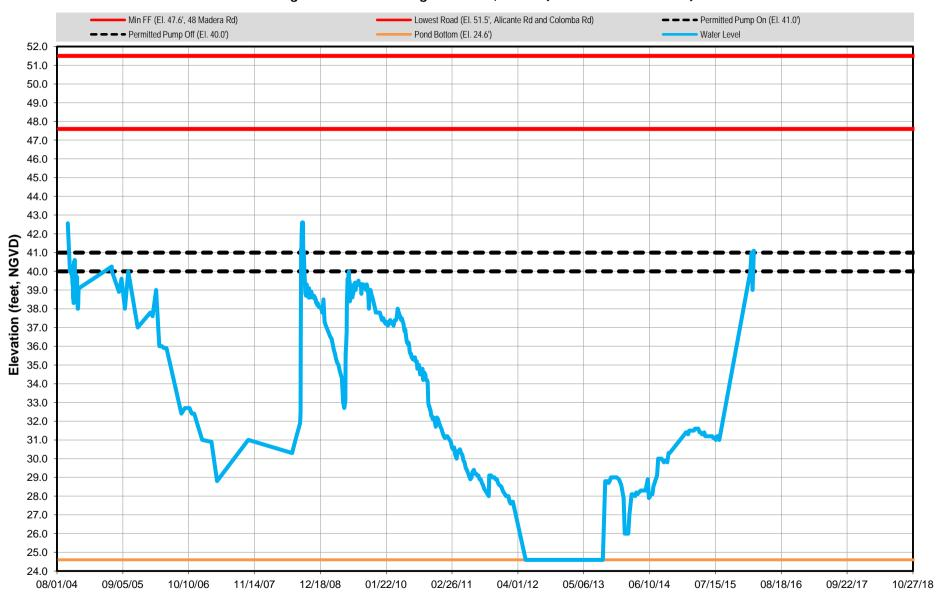
# Gasline Lake Water Levels (located south of Hufford Dr, west of I-4, north of E. Highbanks Rd, and east of Enterprise Rd) Highest Recorded Stage = 46.0 ft, NGVD (09/18/05)



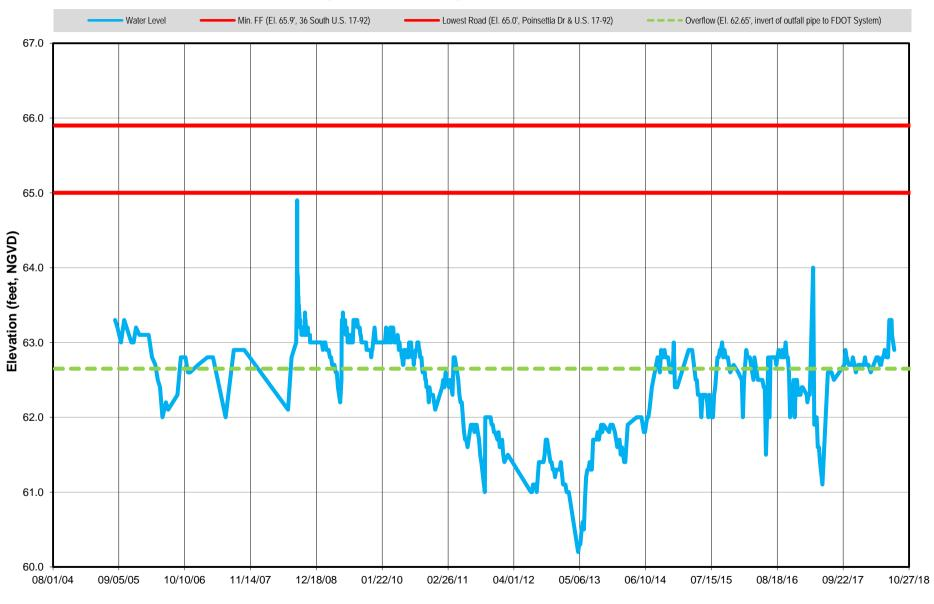
Gem Lake Water Levels
(located south of E. Highbanks Rd, west of Madera Rd, north of Half Moon Lake, and east of Naranja Rd)
Highest Recorded Stage = 40.7 ft, NGVD (10/09/04)



# Half Moon Lake Water Levels (located south of Gem Lake, west of Madera Rd, north of Colomba Rd, and east of Alicante Rd) Highest Recorded Stage = 42.6 ft, NGVD (10/06/04 and 08/30/08)



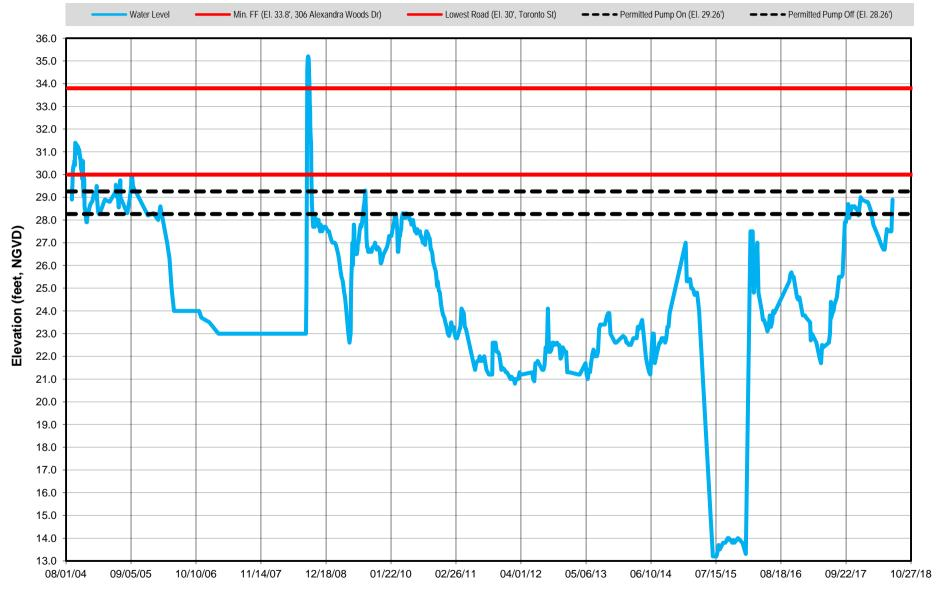
# Lake Hibiscus Water Levels (located south of W. Highbanks Rd, west of U.S. Highway 17-92, north of Azalea Dr, and east of S. Shell Rd) Highest Recorded Stage = 64.9 ft, NGVD (08/23/08)



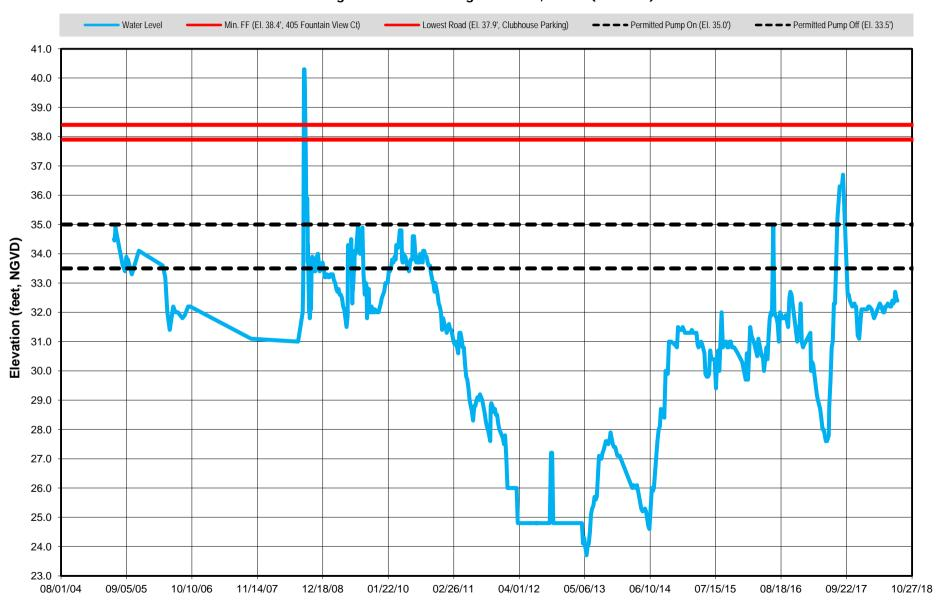
### **James Pond Water Levels**

## (located south of Glen Abbey Ln, west of Enterprise Rd, north of Alexandra Woods Dr, and east of S. Pine Meadow Dr)

Highest Recorded Stage = 35.2 ft, NGVD (08/30/08)



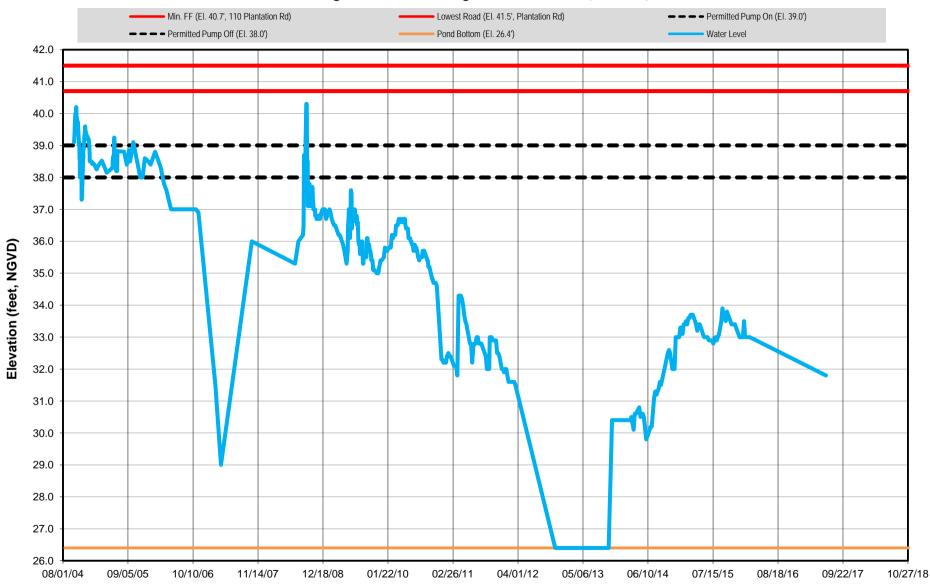
# Kings Lake Water Levels (located south, east, and west of Kingslake Dr and north of Lower Lake) Highest Recorded Stage = 40.3 ft, NGVD (08/25/08)



# Lake Lago Linda Water Levels (located south of Valencia Rd, west of Naranja Rd, north of Santiago Rd, and east of Serena Rd) Highest Recorded Stage = 48.7 ft, NGVD (11/24/04)



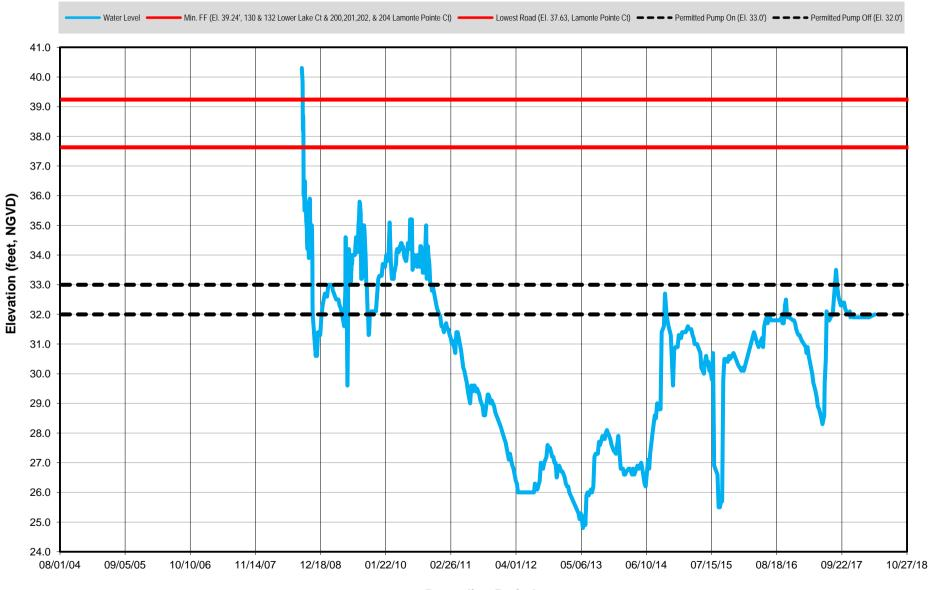
# Lake of the Woods Water Levels (located south of DeBary Dr, west of Margarita Rd, north of Platation Rd, and east of Naranja Rd) Highest Recorded Stage = 40.3 ft, NGVD (09/06/08)



# Lake Louise Water Levels (located south of Angeles Rd, west of Bonita Rd, north of Plumosa Rd, and east of Matanzas Rd) Highest Recorded Stage = 28.7 ft, NGVD (09/04/08)



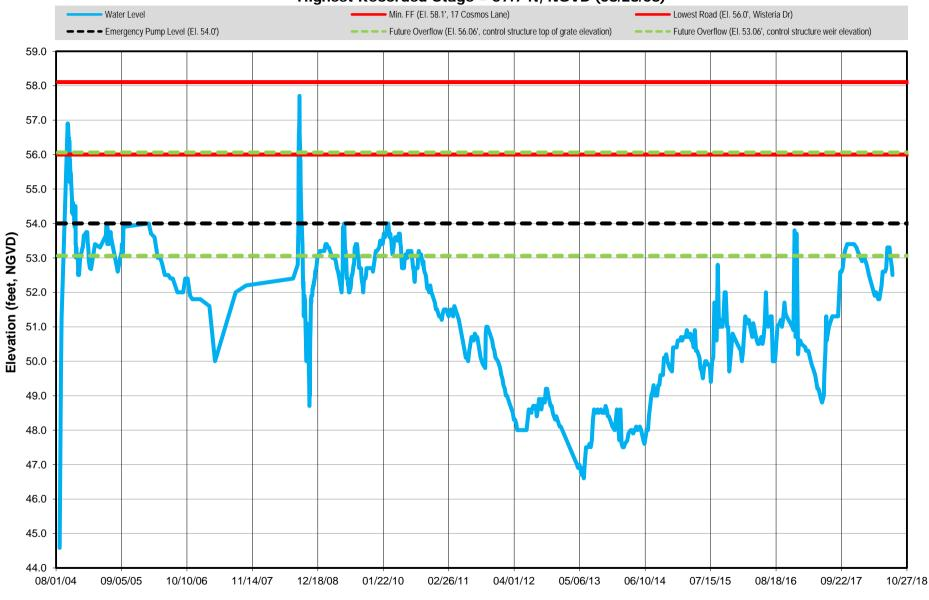
Lower Lake
(located south of Kings Lake, west of Lower Lake Ct, north of DeBary Plantation Blvd, and east of Lourdan Ct)
Highest Recorded Stage = 40.3 ft, NGVD (08/25/08)



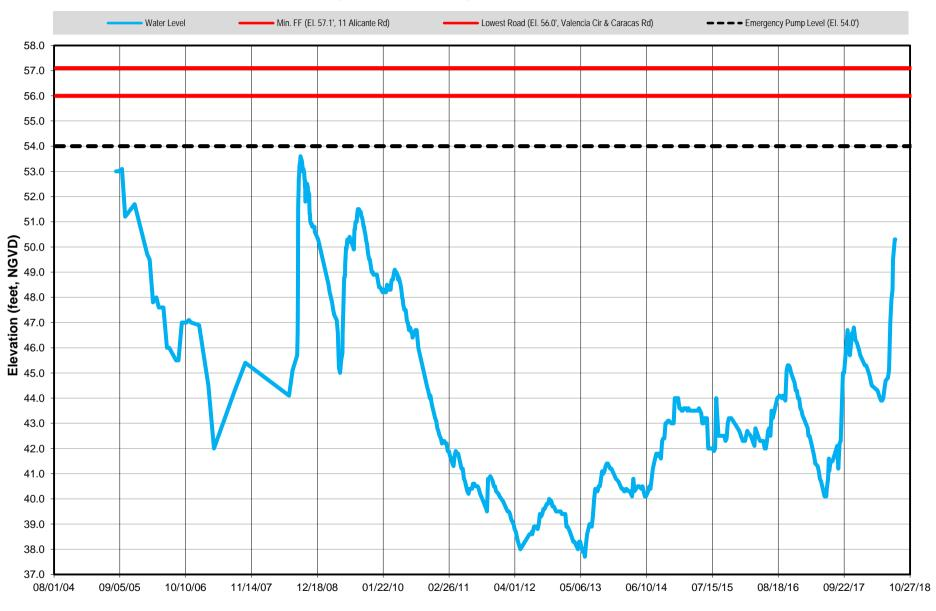
Lake Marie Water Levels
(located south of Azalea Dr, west of U.S. Highway 17-92, north of Sunset Dr, and east of S. Shell Rd)
Highest Recorded Stage = 64.9 ft, NGVD (08/24/08)



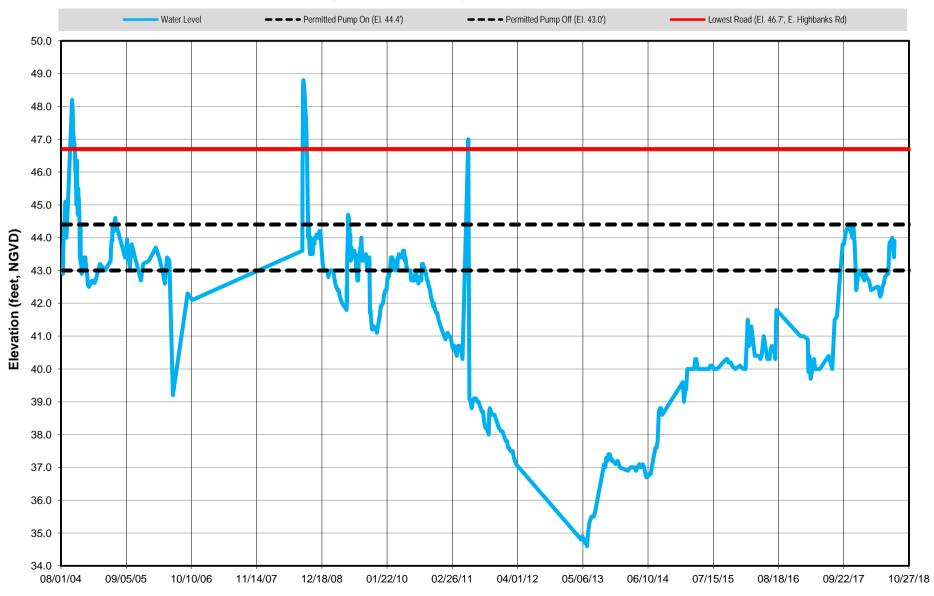
# Lake Maud Water Levels (located south of Cosmos Ln, west of Bougainvillea Dr, north of Jasmine Dr, and east of Wisteria Dr) Highest Recorded Stage = 57.7 ft, NGVD (08/28/08)



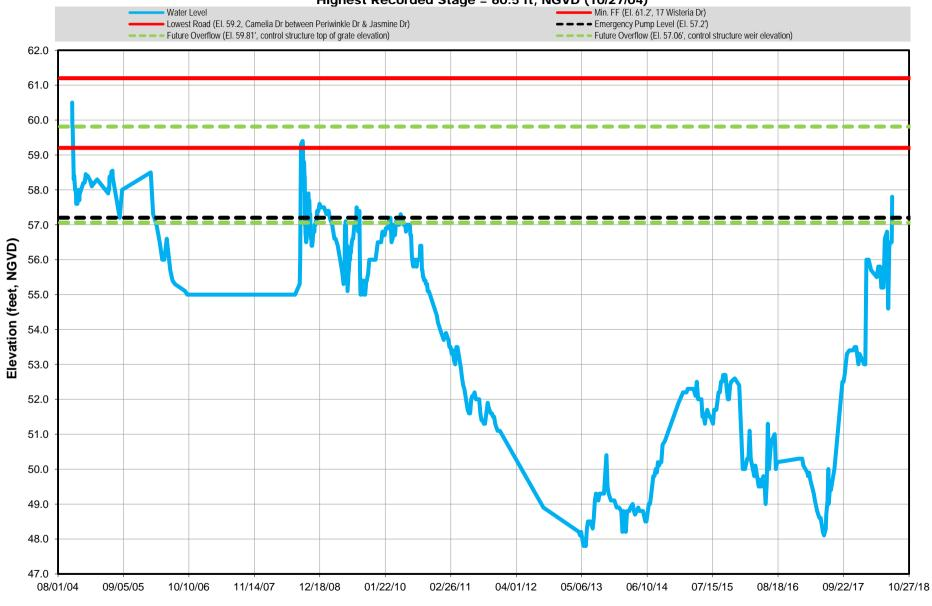
# Mirror Lake Water Levels (located south of Angeles Rd, west of Matanzas Rd, north of DeBary Dr, and east of Naranja Rd) Highest Recorded Stage = 53.6 ft, NGVD (09/07/08)



No Name Lake Water Levels
(located south of Spring Glen Dr, west of Pine Side Dr, north of E. Highbanks Rd, and east of U.S. Highway 17-92)
Highest Recorded Stage = 48.8 ft, NGVD (08/26/08)

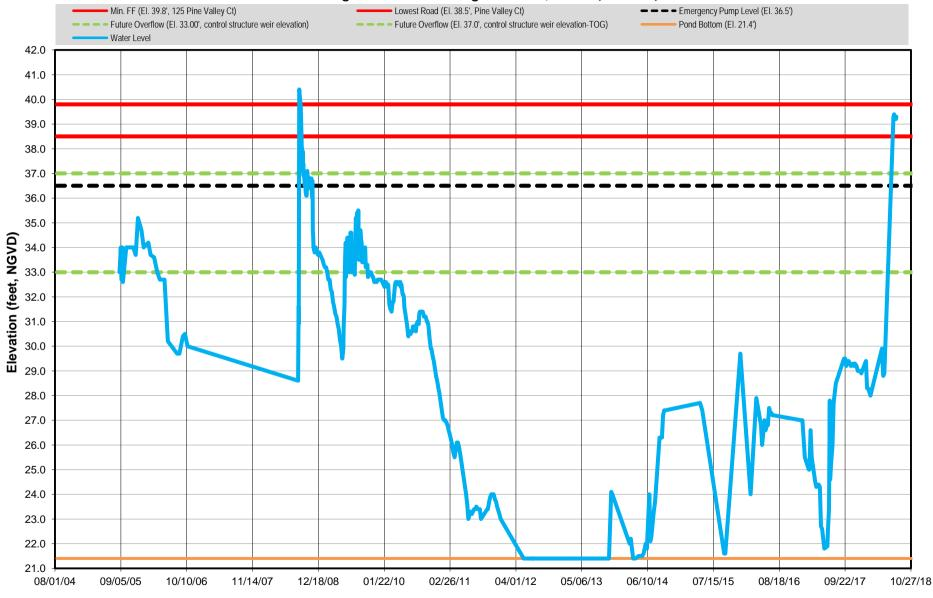


# Lake Olivia Water Levels (located south of Jasmine Dr, west and north of Camelia Dr, and east of Wisteria Dr) Highest Recorded Stage = 60.5 ft, NGVD (10/27/04)



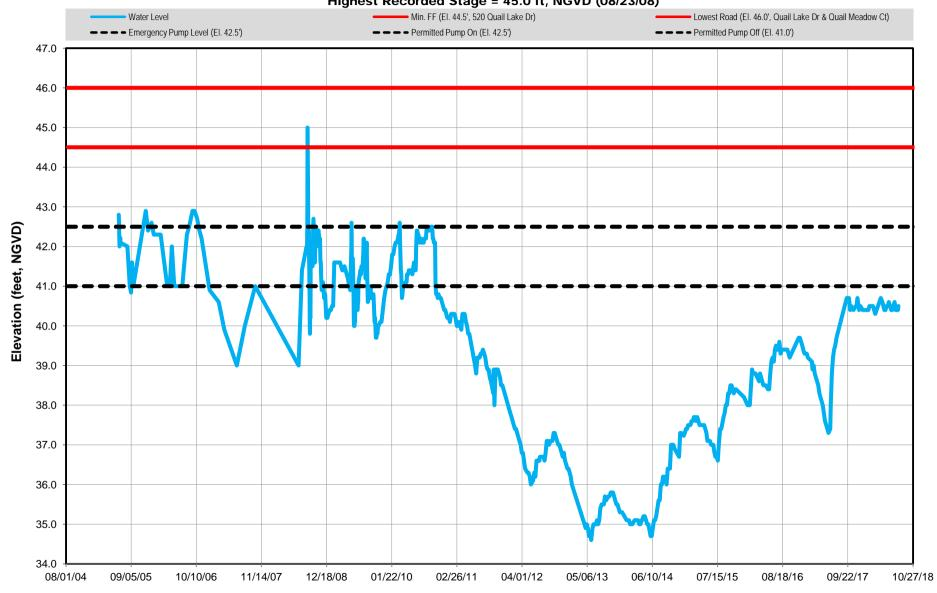
### Pine Valley Ct Pond North Water Levels

(located south of S. Woodberry Dr, west and north of Pine Valley Ct, and east of U.S. Highway 17-92)
Highest Recorded Stage = 40.4 ft, NGVD (08/24/08)

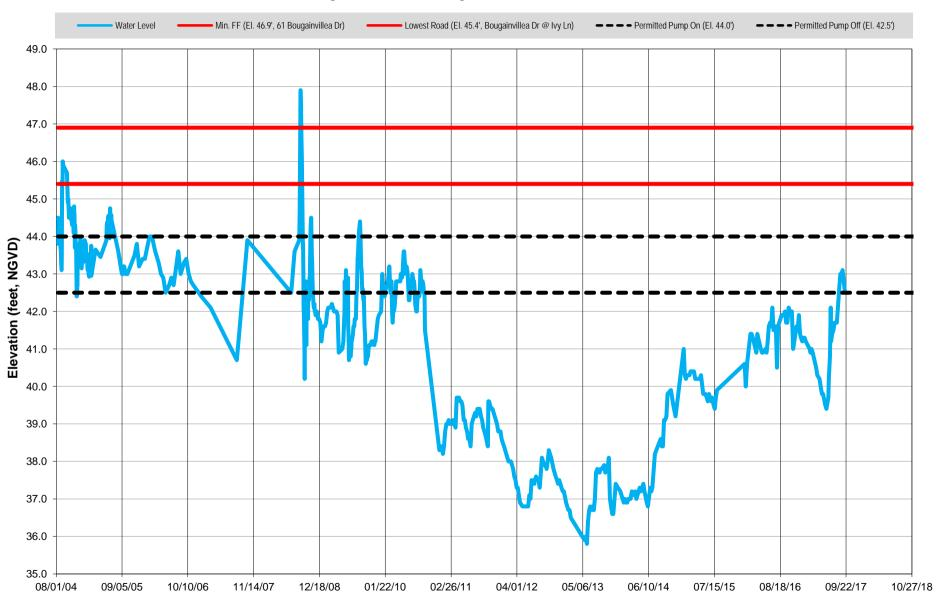


### Quail Lake Water Levels

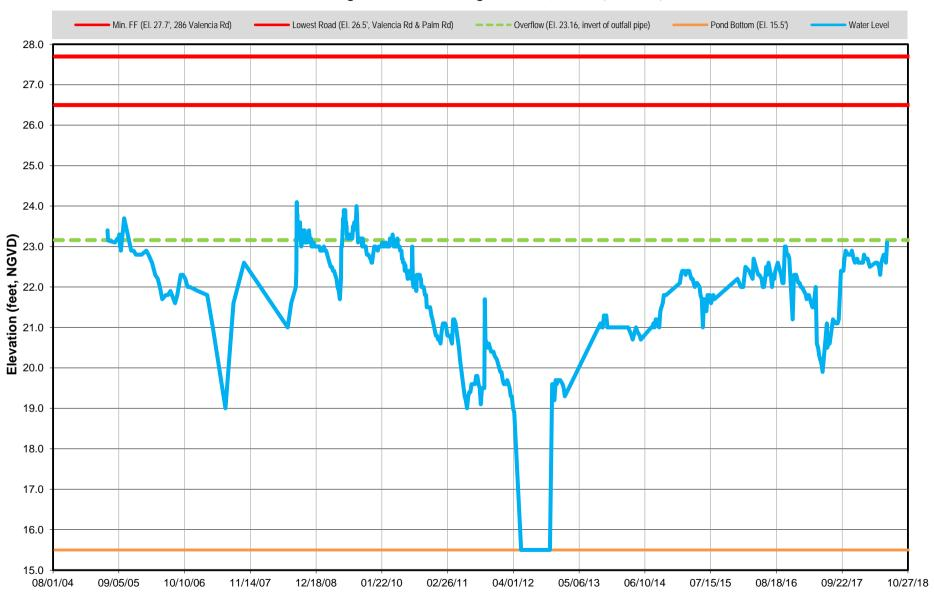
(located south and west of Quail Lake Dr, north of DeBary Plantation Blvd, and east of Quail Down Dr)
Highest Recorded Stage = 45.0 ft, NGVD (08/23/08)



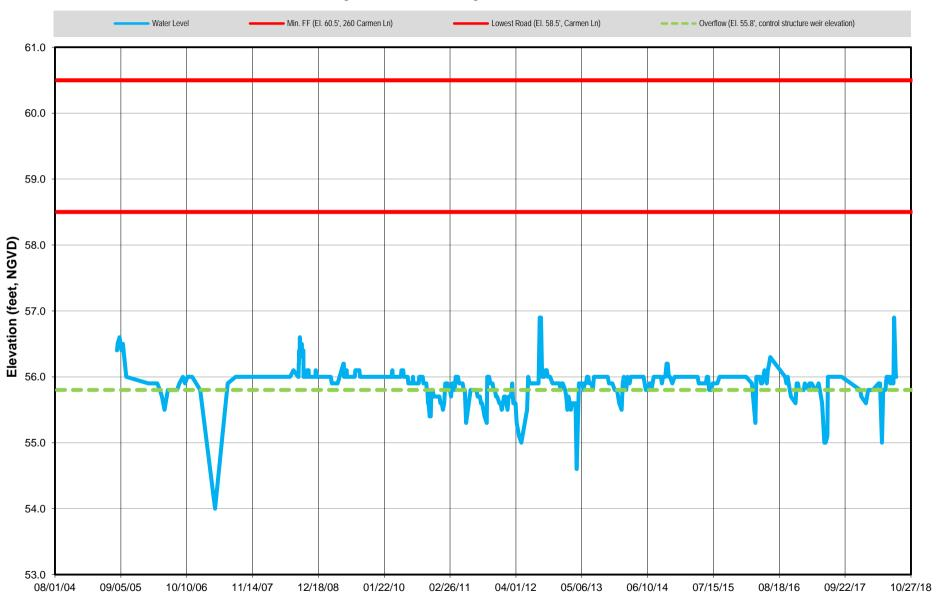
Lake Susan Water Levels
(located south of Dogwood Tr, west of U.S. Highway 17-92, north of Larkspur Ln, and east of Bougainvillea Dr)
Highest Recorded Stage = 47.9 ft, NGVD (08/25/08)



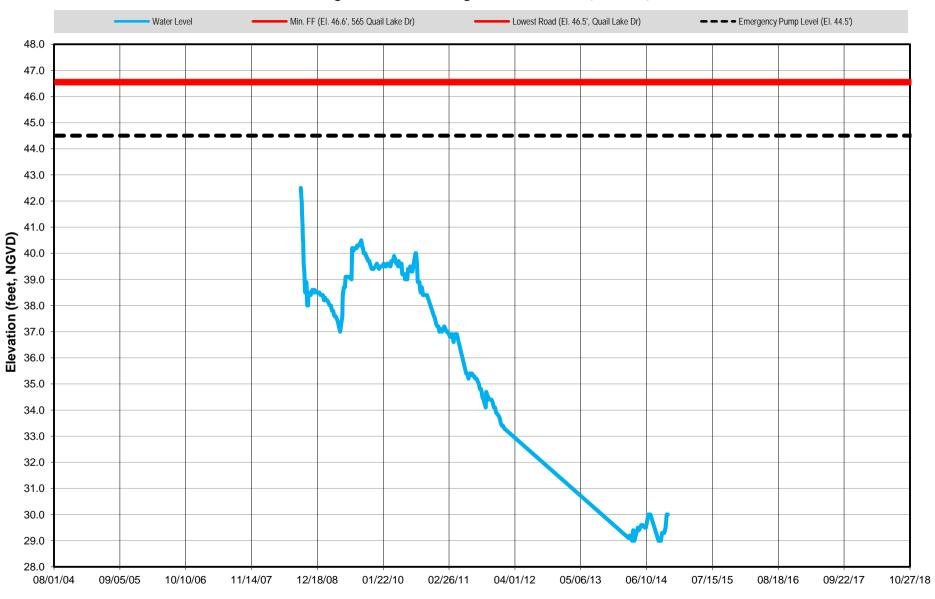
Tropic Lagoon Water Levels
(located south of E. Constance Rd, west of Palm Rd, north of Valencia Rd, and east of Floridana Rd)
Highest Recorded Stage = 24.1 ft, NGVD (08/23/08)



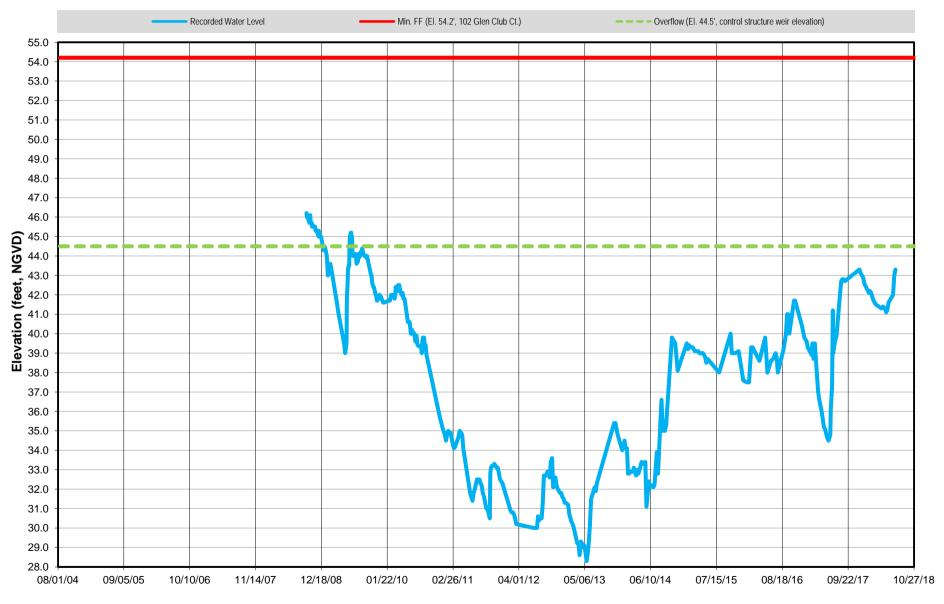
# Turtle Pond Water Levels (located south of E. Highbanks Rd, west of Floridana Rd, north of Carmen Ln, and east of El Dorado Dr) Highest Recorded Stage = 56.8 ft, NGVD (02/25/07)



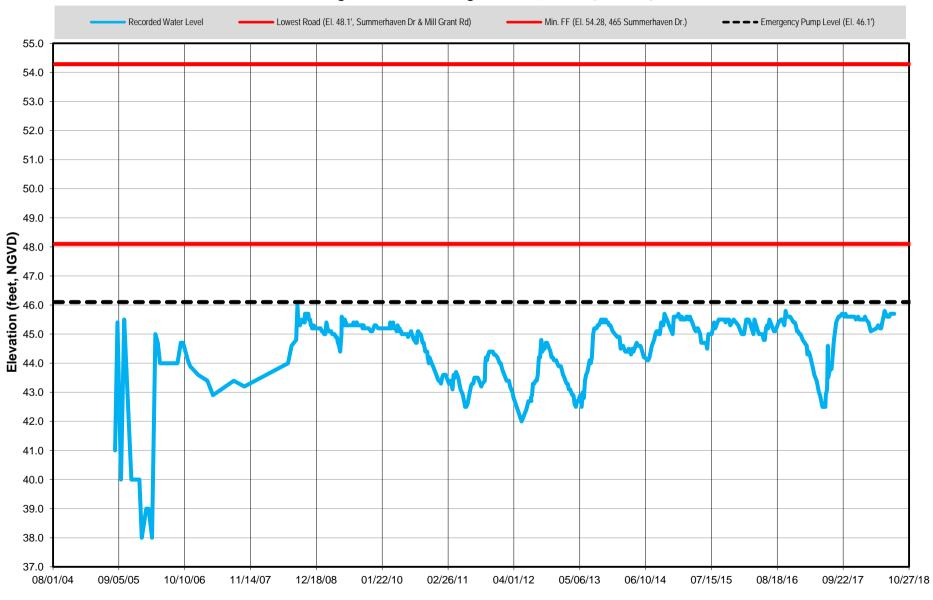
# Twin Lakes Water Levels (located south of W. Roberts St, west of Alice Dr, and north of Quail Lake Dr) Highest Recorded Stage = 42.5 ft, NGVD (09/08/08)



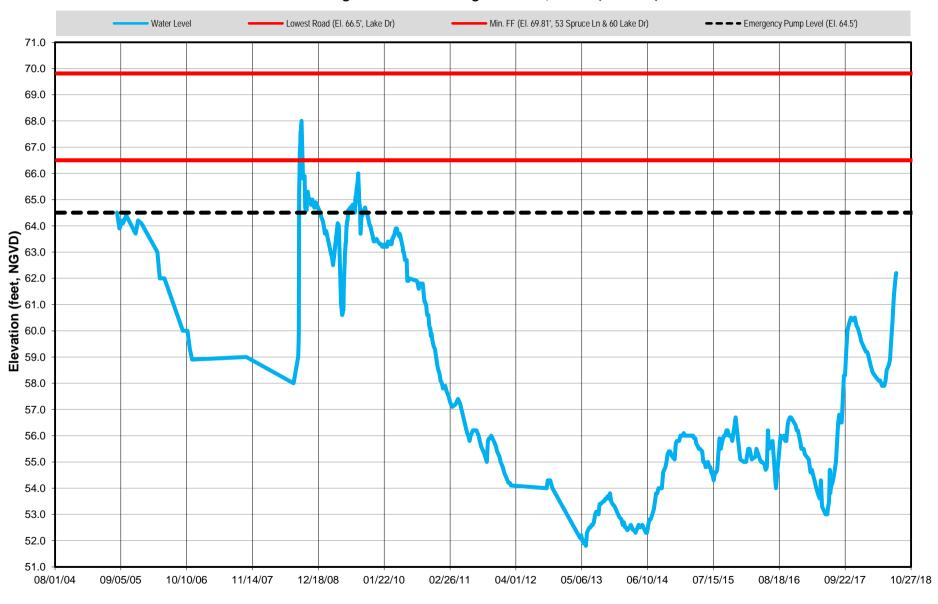
# Unnamed Lake #2 (DeBary Freedom Lake) Water Levels (located south of Pine Valley Ct, west of Glen Club Dr, north of Pine Meadow Dr, and east of U.S. Highway 17-92) Highest Recorded Stage = 46.2 ft, NGVD (09/18/08)



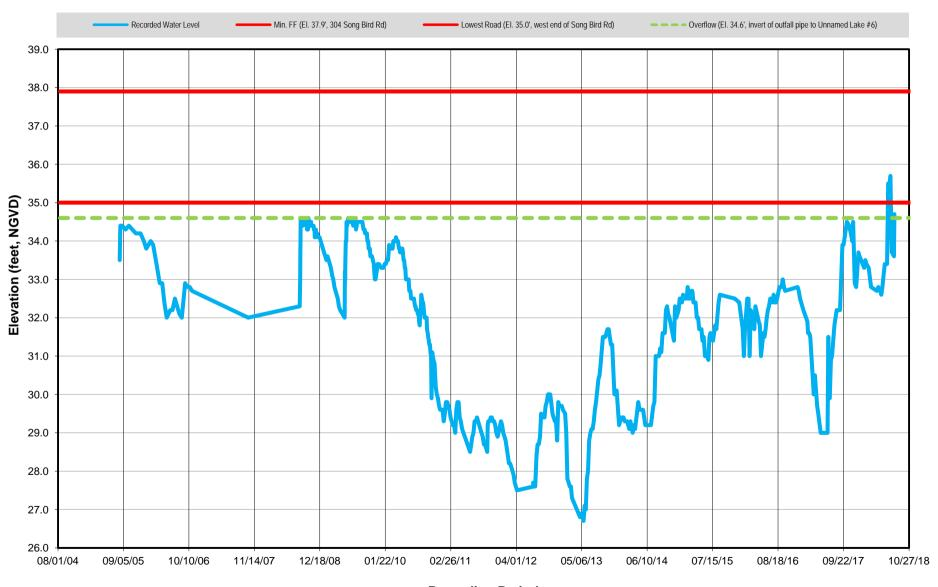
# Unnamed Lake #3 (Eye of the Eagle Lake) Water Levels (located south of Summerhaven Dr, west of Spring Lake Dr, north of Pond Ct, and east of Enterprise Rd) Highest Recorded Stage = 51.3 ft, NGVD (08/25/08)



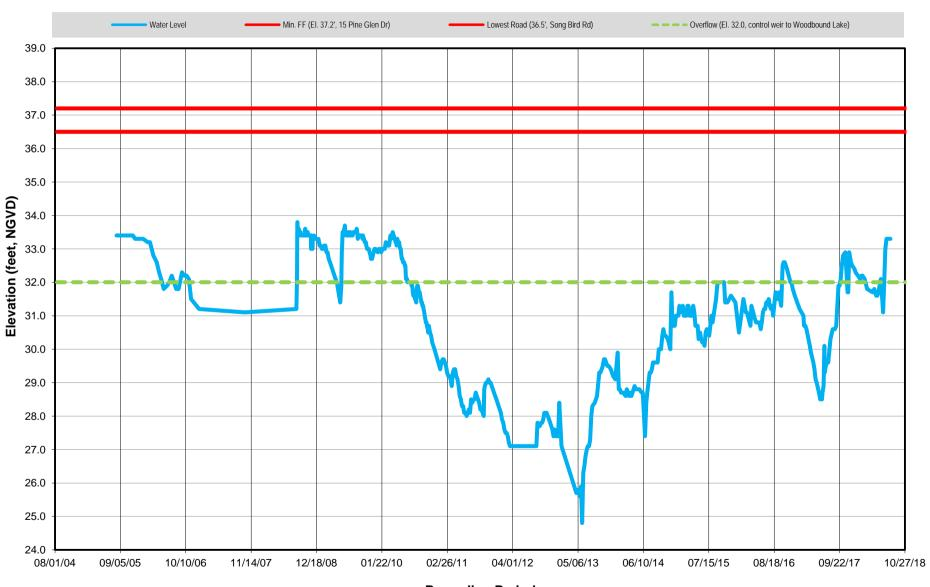
# Unnamed Lake #4 (Eagles Eye Lake) Water Level (located south of Crystal Pine Dr, west of S. Shell Rd, north of Lake Dr, and east of Spruce Ln) Highest Recorded Stage = 68.0 ft, NGVD (09/07/08)



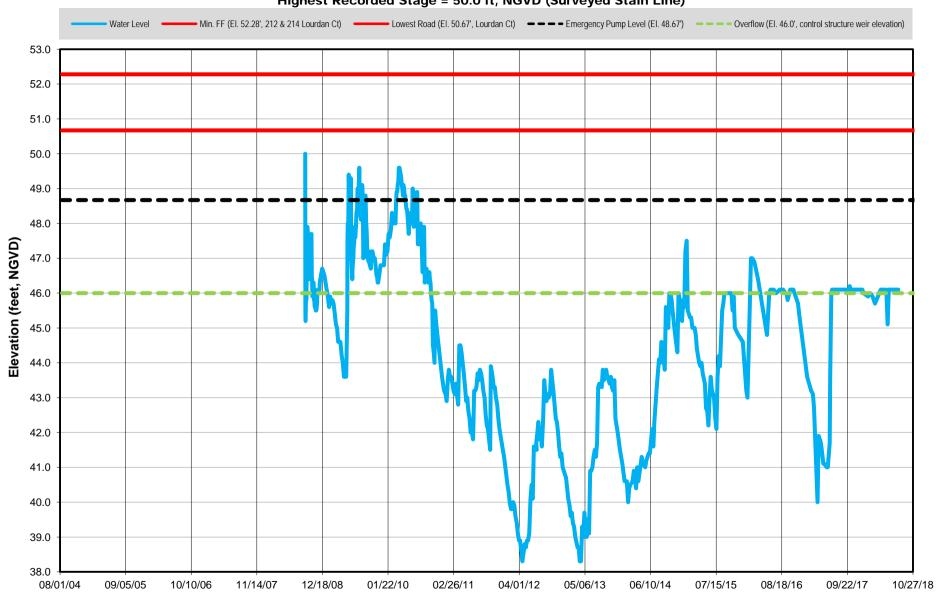
# Unnamed Lake #5 (Golden Eagle Lake) Water Levels (located south of E. Highbanks Rd, west of Pine Glen Dr, north of Song Bird Rd, and east of Floridana Rd) Highest Recorded Stage = 34.6 ft, NGVD (08/23/08)



# Unnamed Lake #6 (Peaceful Eagle Lake) Water Levels (located south of E. Highbanks Rd, west of Bass Lake Rd, north of Song Bird Rd, and east of Pine Glen Dr) Highest Recorded Stage = 33.8 ft, NGVD (08/23/08)



# Upper Lake Water Levels (located west of Lourdan Ct, north of DeBary Plantation Blvd, and east of LA Creek Ct) Highest Recorded Stage = 50.0 ft, NGVD (Surveyed Stain Line)



# Woodbound Lake Water Levels (located south of Bonita Rd, west of Bass Lake Rd, north of Deleon Rd, and east of Fern Crest Dr) Highest Recorded Stage = 31.8 ft, NGVD (08/29/08)

